# Far from the madd(en)ing crowd : Rob Morrey's personal Swiss A to Z

Autor(en): **Morrey**, **Rob** 

Objekttyp: Article

Zeitschrift: Swiss express : the Swiss Railways Society journal

Band (Jahr): - (2008)

Heft 96

PDF erstellt am: **06.08.2024** 

Persistenter Link: https://doi.org/10.5169/seals-854651

#### Nutzungsbedingungen

Die ETH-Bibliothek ist Anbieterin der digitalisierten Zeitschriften. Sie besitzt keine Urheberrechte an den Inhalten der Zeitschriften. Die Rechte liegen in der Regel bei den Herausgebern. Die auf der Plattform e-periodica veröffentlichten Dokumente stehen für nicht-kommerzielle Zwecke in Lehre und Forschung sowie für die private Nutzung frei zur Verfügung. Einzelne Dateien oder Ausdrucke aus diesem Angebot können zusammen mit diesen Nutzungsbedingungen und den korrekten Herkunftsbezeichnungen weitergegeben werden.

Das Veröffentlichen von Bildern in Print- und Online-Publikationen ist nur mit vorheriger Genehmigung der Rechteinhaber erlaubt. Die systematische Speicherung von Teilen des elektronischen Angebots auf anderen Servern bedarf ebenfalls des schriftlichen Einverständnisses der Rechteinhaber.

#### Haftungsausschluss

Alle Angaben erfolgen ohne Gewähr für Vollständigkeit oder Richtigkeit. Es wird keine Haftung übernommen für Schäden durch die Verwendung von Informationen aus diesem Online-Angebot oder durch das Fehlen von Informationen. Dies gilt auch für Inhalte Dritter, die über dieses Angebot zugänglich sind.

Ein Dienst der *ETH-Bibliothek* ETH Zürich, Rämistrasse 101, 8092 Zürich, Schweiz, www.library.ethz.ch

# FAR FROM THE MADD(EN)ING CROWD Rob Morrey's personal Swiss A to Z

PHOTOS: Rob Morrey.

I love Switzerland, its trains and its buses. I do not, however, like crowded places. This may explain why I watch football at Port Vale! The Swiss Pass is to me one of the Wonders-of-the-World, so I have written my A to Z of places to visit in my favourite country with a Pass, whilst avoiding the hordes.

#### A - Les Avants.

A lovely village at the top of the MOB's climb out of Montreux. A funicular on offer too.



# **B** – Boudry.

This pretty wine village is at the end of the tram route from Neuchâtel. Vintage trams on occasions too.

### C - Chexbres.

High above Lac Leman, on the quiet Vevey to Puidoux line. Lovely walks (downhill!), spectacular lake views from the trains.

## D – Dolderbahn.

A rack railway that takes you out of

central Zürich up to a green hilltop. Peace and tranquillity!

### E – Echallens.

Headquarters/depot of the LEB metre gauge line from Lausanne to Bercher. Nice, peaceful town and steam hauled trains at weekends

#### F - Frauenfeld.

A big town but not on the tourist beat. Frauenfeld-Wil Bahn trains run through the streets, their striped livery is not for those of a nervous disposition.



#### G - Grandvaux.

A station on the Lausanne to Bern line, high above Lac Leman. Wonderfully

scenic walks to the lake or along by the railway to the halt at Bossière (all gently downhill).

#### H - Heiden.


Arrive by standard gauge rack railway from Rorschach or by double-decker bus from St Gallen. Nice. Pleasant. Quiet.

#### – L'Isle-Mont-la-Ville.

At the end of a branch off a branch. Not a tourist in sight. The trains (which are sometimes a minibus) run from Apples – the core of the BAM system.

# J − Juf.

At 2126m the highest Swiss village inhabited all year round. At the end of bus route from Andeer, on the San Bernardino road. Tiny village, one pub (the Juf hostel?!).



K – Klosters Dorf. A delightful downhill walk with, gorgeous views, from the bustling Klosters RhB station.



# L - Ligerz.

Photogenic village on a single track section of the Neuchatel to Biel mainline. The back gardens of houses are virtually on the platform. Vine-growing area. Also a funicular up the Tessenberg.

### M – Montbovon.

Junction of the MOB and the TPF(GFM). Street running by Bulle trains. Worth stopping-off here – although the cocooned tourists of the Panoramic Expresses never do.




N – Nesslau – Neu St Johann. Country terminus of an SOB branch in North East Switzerland with an adjacent bus depot. Post Buses (often doubledeckers) run to Buchs, Schwägalp (for Säntis cable-car) and Urnäsch.



O – Orbe.

Walled town, very French in appearance, at end of short branch line from Chavornay. Frequent buses to Yverdon-les-Bains too.



P – Passo del San Bernardino.
Better views than from the tunnel beneath! A typical alpine pass road with numerous hairpin bends on the eastern side. Summit hostelry serves Scenic Coffee.

R – Riffelalp.

The crowds go up to Gornergrat, the discerning alight halfway at Riffelalp. Level walk, or restored battery tram to hotels/eateries. Breathtaking views of the Matterhorn.


**S** – St Gingolph.

Occasional trains from Monthey, or boats from Montreux. The town is split with the Swiss/French border cutting the community in half. Station has panoramic views of Lac Leman and the Swiss Alps. The railway westward to Evian is disused – which says a lot about SNCF...



T – Tschiertschen.

Catch the bus from Chur to this magical village at the end of the road – therefore no through traffic. Lovely



views of the Arosa line across the valley. Super public toilet as well – I mention this in passing!

## U – Unterbäch.

No buses or trains – just a cable car from Raron. Panoramic view of the BLS Südrampe.



V – Val d'Illiez.

Crossing place on the AOMC line to Champéry. Picture-postcard buildings and scenery.

W - Wieldlisbach.

On the Solothurn-Niederbipp-Langenthal line. Really charming historic main street in this little known backwater.

X – Kerzers.

Yes, I know that it does not start with 'X' but two railways (Murten to Lyss and Bern to Neuchâtel) cross here on a diamond crossing. Station dominated by a large mechanical signal box – now a museum.

**Z**– Zweisimmen.

A busy place, but only for passengers changing between the gauges. Station has much of interest for those prepared to linger a while. Few do.

So there we are. Yes, I accept Q and Y are missing – but I just have not been to any suitable candidates. Yet. I have been to all the others listed, and enjoyed every minute. The versatility of the Swiss Pass has made it all possible – only Riffelalp was not "free". For my next Swiss holiday (the 25th consecutive one) I intend to go from an A to a Z, Adelboden to Zinal. I do hope that I do not meet crowds on the way!!

Editor's note: - To add a 'Q' to his list I am sure Rob would appreciate Quinten, a tiny community on the north shore of the Walensee. No roads lead there – it is a boat from Murg on the south shore, or a good walk from Walenstadt at the east end of the lake. Rob has not referred-to Yverdon-les-Bains on Lac de Neuchâtel, but I understand that it is too busy for him. However, for another 'Y' there is the small Commune of Yens that Rob would have passed through whilst riding the BAM (Bière-Apples-Morges) en-route to L'Isle. I do not know of a community whose name starts with an 'X' in Switzerland, so we will allow him Kerzers!